Transportation, Land Use, and Economic Development

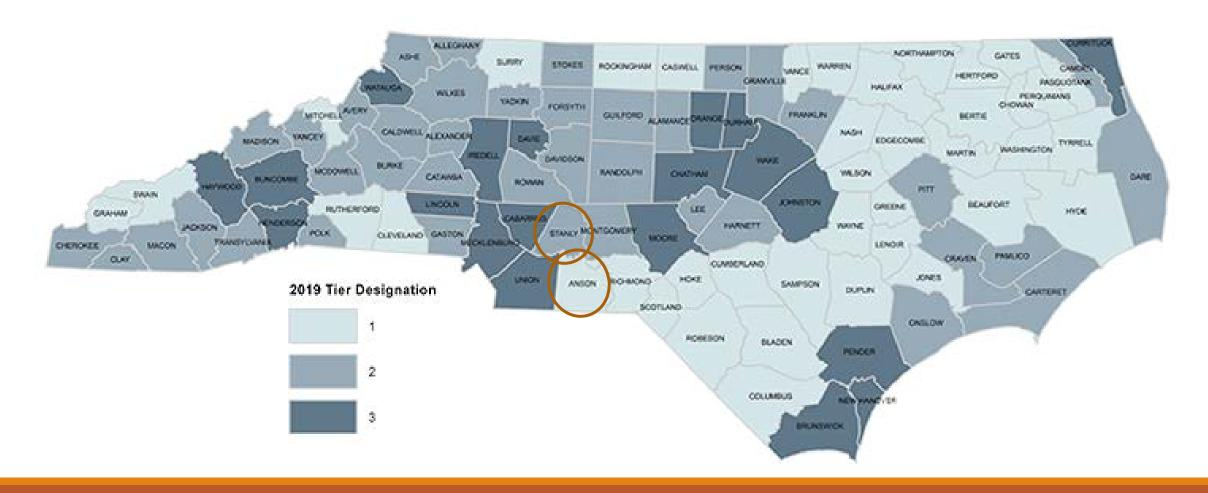
Jessica Hill, AICP, PMP Assistant Planning Director CCOG Dana Stoogenke, AICP Transportation Planner Town of Matthews

Working in a Silo?



https://www.goodfreephotos.com

Stanly and Anson Counties



The How?

- A little extra money....
- CCOG has great data!
- A little staff time...
- Willing stakeholders!



Intersection of Economic Development, Transportation Planning, and Land Use Planning in the Rocky River Rural Planning Organization (RRRPO)

September 21, 2018



Purpose

Mobility of people & goods for social and economic activities is vital to the well-functioning of communities

A comprehensive approach is needed to meet mobility needs

This investigation combined three perspectives


- Transportation Planning
- Land Use Planning
- Economic Development

The Report

Identified areas of opportunity in Anson and Stanly County

Made recommendations to strengthen planning & coordination efforts between:

- Rocky River Planning Organization
- Municipal and County Governments
- Economic Development Organizations



Data Sources

National Sources

- Census (2010 Decennial, and 2017 ACS)
- Jobseq
- State Sources
- NC Budget Management Office
- Regional Sources
- 2013 CONNECT Our Future
- 2015 IMCP Value Chain Industries Report
- 2016 Greater Charlotte Regional Freight Mobility Plan
- Local Sources
- CTP
- County & Municipal Land Use & Zoning

Investigated

- Transportation Infrastructure Road, Rail, and Air
- Land Use Zoning
- Utilities Water, Sewer, and Broadband
- Primary industries Eight Value Chain Industries

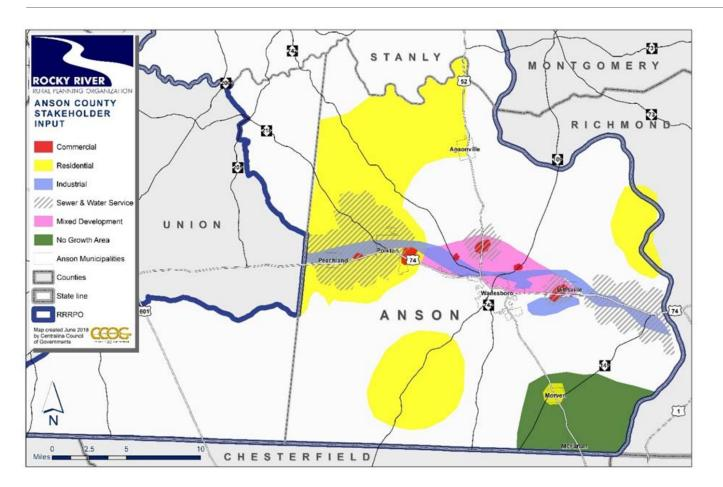
Two Stakeholder Meetings

Identify County's strengths, weaknesses, opportunities, and threats:

- Residential Growth,
- Industrial Growth,
- Commercial Growth
- Land Use Planning, and
- Economic Development

STRENGTHS	OPPORTUNITIES
WEAKNESSES	THREATS

Anson County

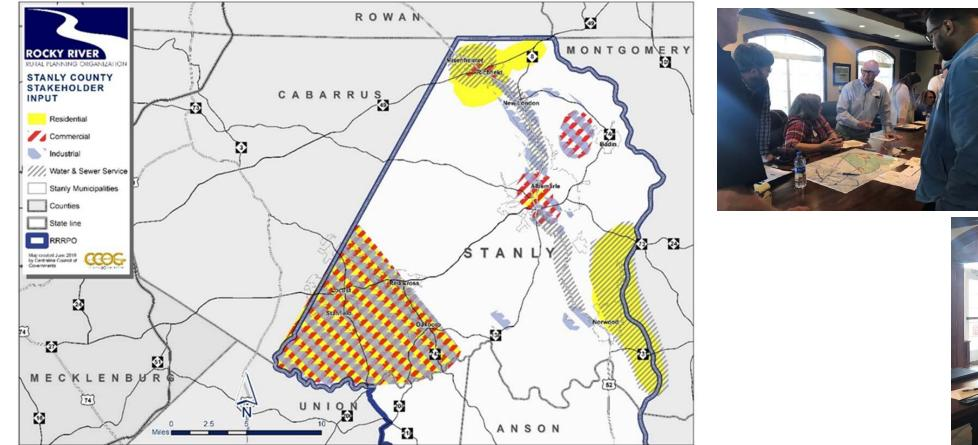








Stanly County





Recommendations

Policy Recommendations in areas:

- Land Use
- Transportation
- Economic Development

General / Collaboration Recommendations

⊕Stanly County							
ID	Recommendation	RRPO	NCDOT	Local Government	Economic Development		
S2.1	Prioritize repair or replacement of functionally obsolete and structurally deficient bridges on the region's Strategic Freight Network.	•					
S2.2	Collaborate with the North Carolina Department of Information Technology Broadband Infrastructure Office to identify fiber infrastructure specifications for conduit which can be included in design and construction cost estimates for road widening and construction projects.	•					
S2.3							
S2.4	Support business/industrial park development through proactive recommendations for road/rail site design and specifications to anticipate potential client/user needs.						

Anson	Anson County							
ID	Recommendation	RRPO	NCDOT	Local Government	Economic Development			
A1.1	Assess the impacts of potential future development in the western section of Anson County to determine the need for broader zoning regulations.							
A1.2	Strengthen access management such as driveway access and curb cuts regulations on major thoroughfares in Anson County such as US HWY 74 and 52.							
A1.3	Preserve industrial and commercial developable land in high- growth areas along major transportation corridor US HWY 74 from Union County to <u>Lilesville</u> by purchasing land or pre-zoning property for the development desired.			•	•			

The Lesson



https://pixabay.com/photos/baby-learn-laptop-question-2709666/